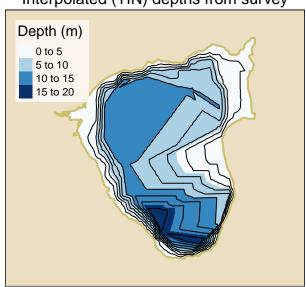
## **LITTLE AVERILL - 07/16/2019**

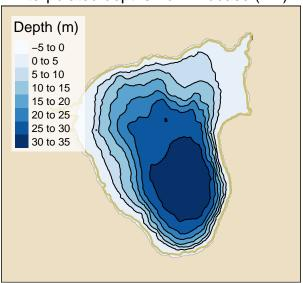
Lake area = 470 acres

## **Depth Maps**

Interpolated (TIN) depths from survey

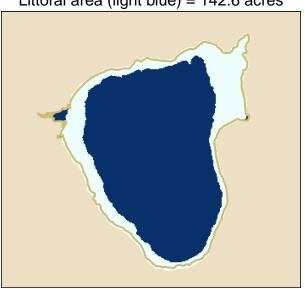


Interpolated depths from Biobase (LW)

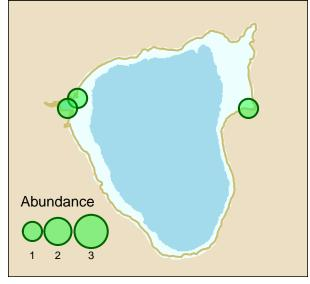


## Littoral Area and Total Macrophyte Abundance

Littoral area (light blue) = 142.6 acres



4.2% of littoral area sites colonized



## **Species Abundance Maps - 1 species**

Equisetum sp.

